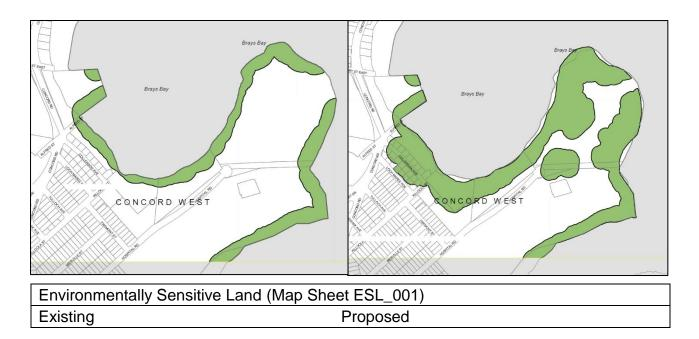
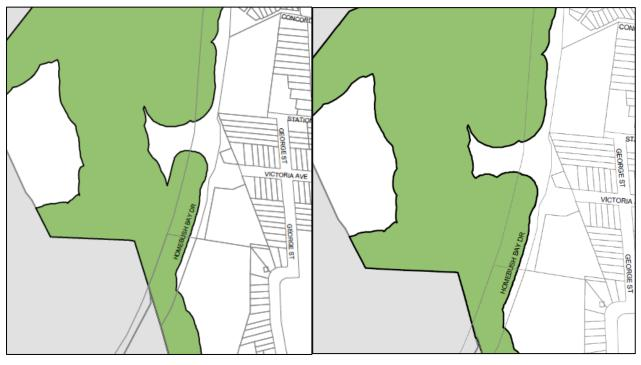
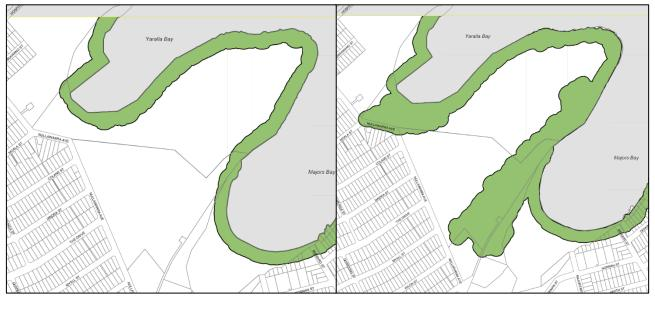
## Addendum to Canada Bay (Amendment 20) - PP\_2019\_CANAD\_003\_00 Current and Proposed ESL maps

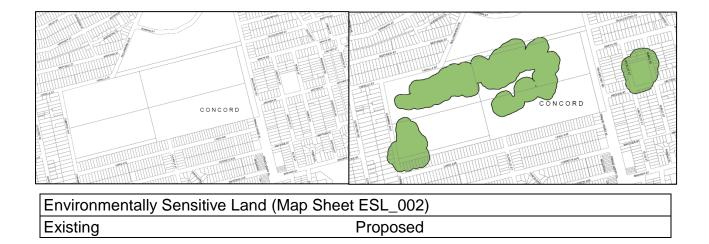


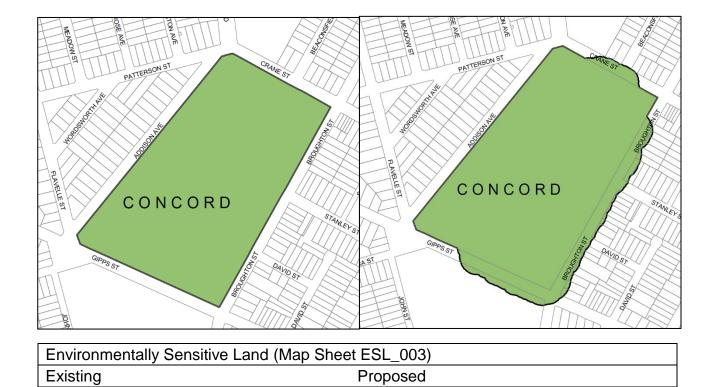


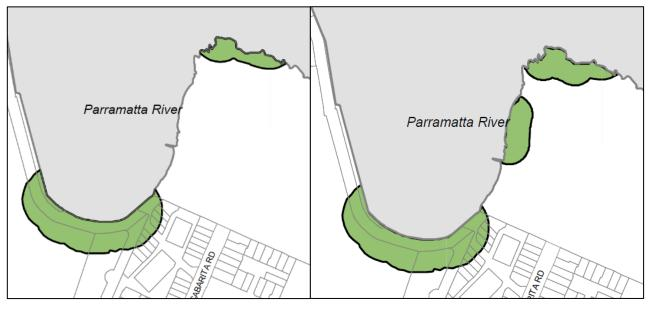
Environmentally Sensitiv	Land (Map Sheet ESL_002)
Existing	Proposed



Environmentally Sensiti	e Land (Map Sheet ESL_002)
Existing	Proposed





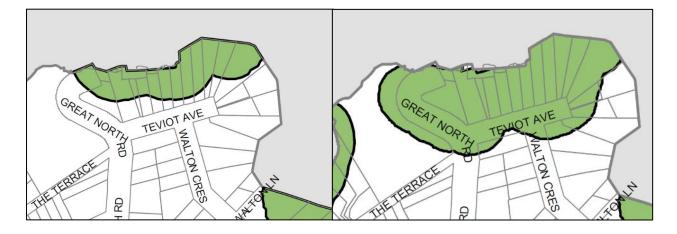


Environmentally Se	ensitive Land (Map Sheet ESL_004)
Existing	Proposed





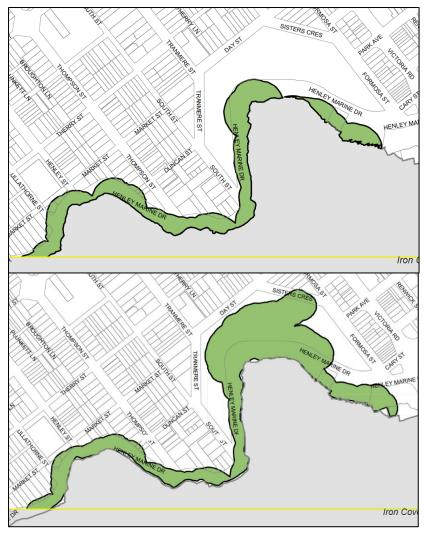
Environmentally Sen	itive Land (Map Sheet ESL_004)
Existing	Proposed



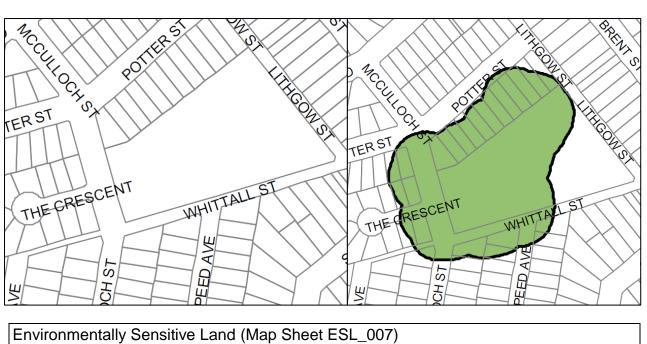
Environmentally	v Sensitive Land (Map Sheet ESL_004)
Existing	Proposed



Environmentally Se	nsitive Land (Map Sheet ESL_005)
Existing	Proposed



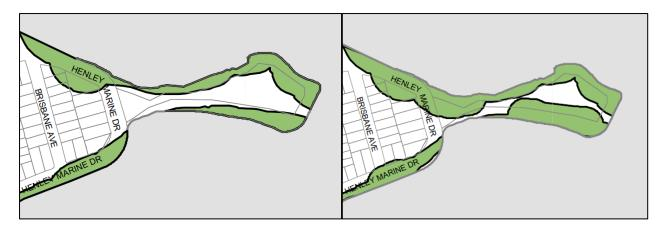
Environmentally Sensitive	e Land (Map Sheet ESL_006)	
Existing (above)	Proposed (below)	



Environmentally Sensitive	Land (Map Sheet ESL_007)
Existing	Proposed



Environmentally Se	sitive Land (Map Sheet ESL_007)
Existing	Proposed



Environmentally Ser	sitive Land (Map Sheet ESL_007)
Existing	Proposed

